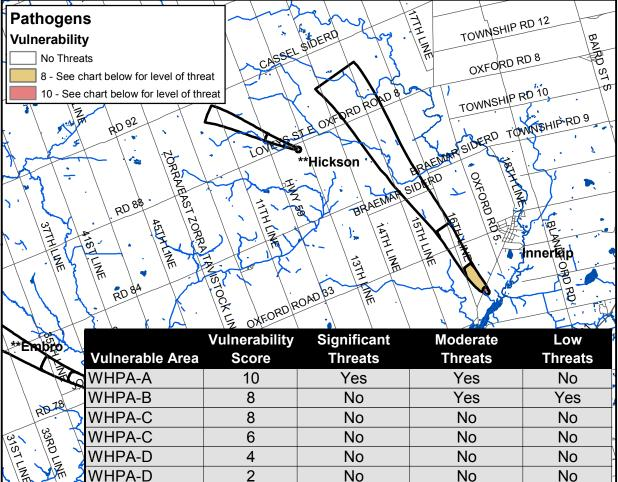
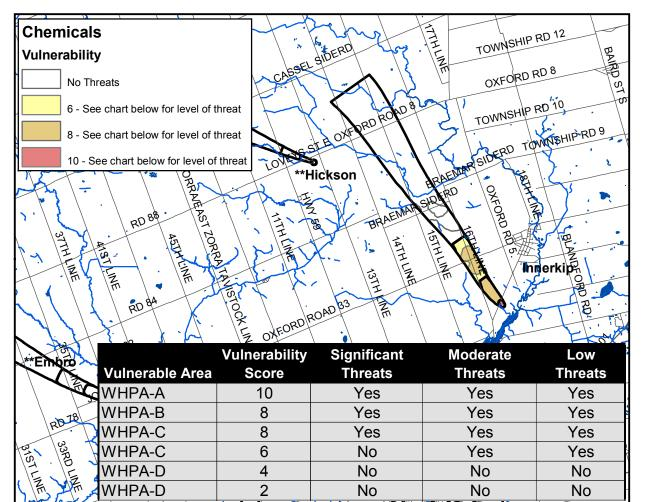


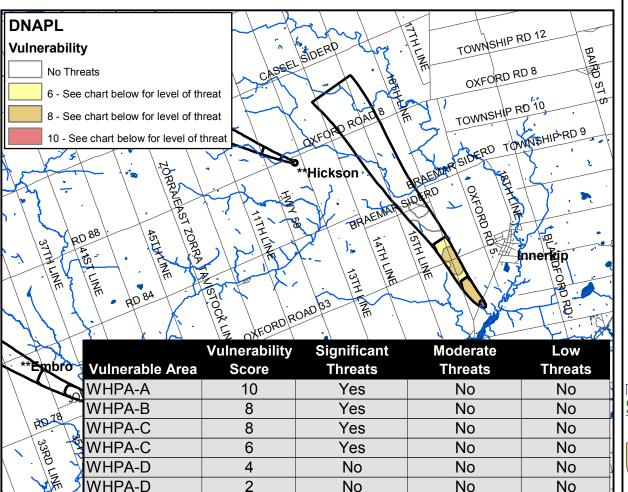
Innerkip

Innerkip

TOWNSHIP ROAD 5

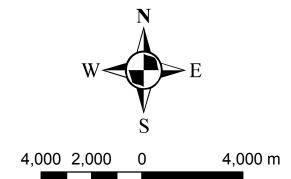






Map 7-3-12 Innerkip **Areas Where Activities** Related to Pathogens, Chemicals or **Dense Nonaqueous Phase** Liquids (DNAPL) are or would be Drinking Water Threats

Upper Thames River Source Protection Area Assessment Report



Map created by UTRCA, August 18, 2010.

Base mapping produced under license with the Ontario Ministry of Natural Resources. © 2010.

Activities Related to Chemicals, DNAPLs and Pathogens as required by Rules 8 and 9 of the Technical Rules: Assessment Report (MOE, proposed amendments August 2009) and as listed in the Tables of Drinking Water Threats (MOÉ, Clean Water Act, 2006).

Wellhead Protection Areas and Vulnerability Assessment as per Part V and VII of the Technical Rules: Assessment Report (MOE, proposed amendments August 2009).

WHPA, Threats Information - Upper Thames River Source Protection Area, Beachville, Hickson, Innerkip, and Thamesford Well Systems Threats Assessment, County of Oxford, Prepared by the County of Oxford, Community and Strategic Planning Office, April 27, 2010.

Note: *Hickson see Map 4-1-10 for complete Vulnerability and WHPA boundaries.

**Embro see Map 7-3-9 and **Hickson see Map 7-3-10 for Drinking Water Threats information



Thames-Sydenham & Region





