

St. Pauls

Vulnerability

Score

10

6

4

Chemicals

Vulnerability

6 - See chart below for level of threat

10 - See chart below for level of threat

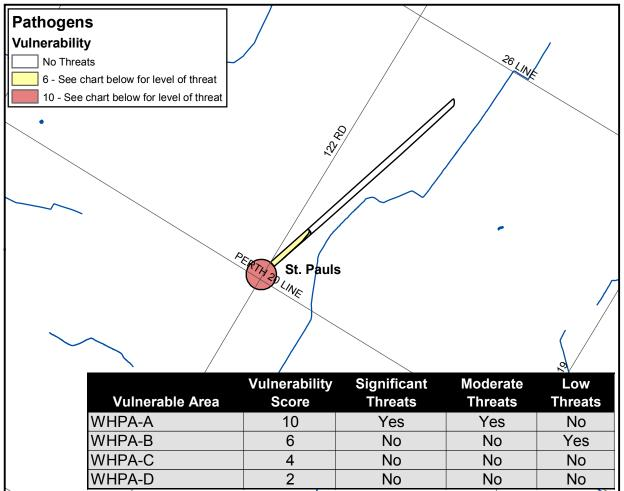
Vulnerable Area

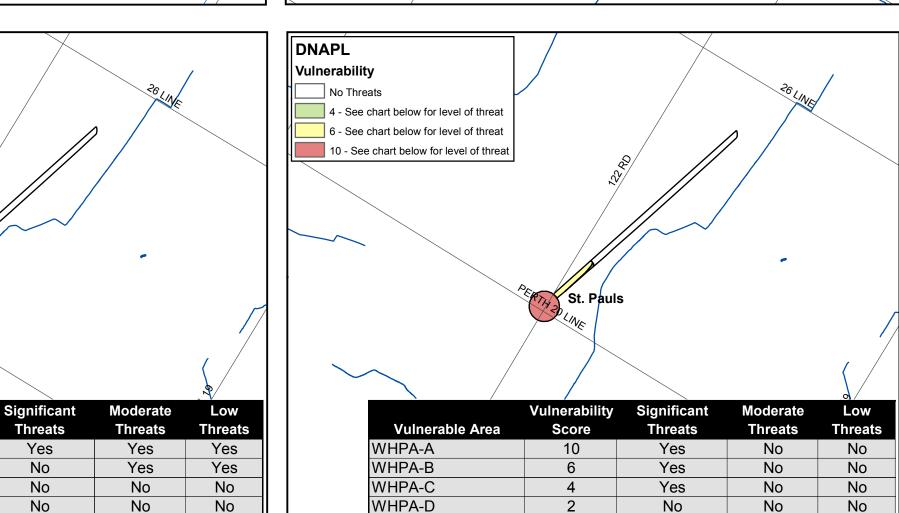
WHPA-A

WHPA-B

WHPA-C

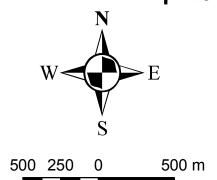
WHPA-D





Map 7-3-22
St. Pauls
Areas Where Activities
Related to
Pathogens, Chemicals or
Dense Nonaqueous Phase
Liquids (DNAPL) are or
would be Drinking Water Threats

## Upper Thames River Source Protection Area Assessment Report



Map created by UTRCA, August 18, 2010.

Base mapping produced under license with the Ontario Ministry of Natural Resources. © 2010.

Activities Related to Chemicals, DNAPLs and Pathogens - as required by Rules 8 and 9 of the Technical Rules: Assessment Report (MOE, proposed amendments August 2009) and as listed in the Tables of Drinking Water Threats (MOE, Clean Water Act, 2006).

Wellhead Protection Areas and Vulnerability Assessment - as per Part V and VII of the Technical Rules: Assessment Report (MOE, proposed amendments August 2009).



Thames-Sydenham & Region





